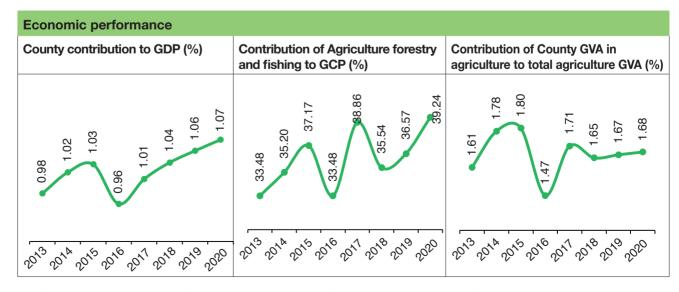
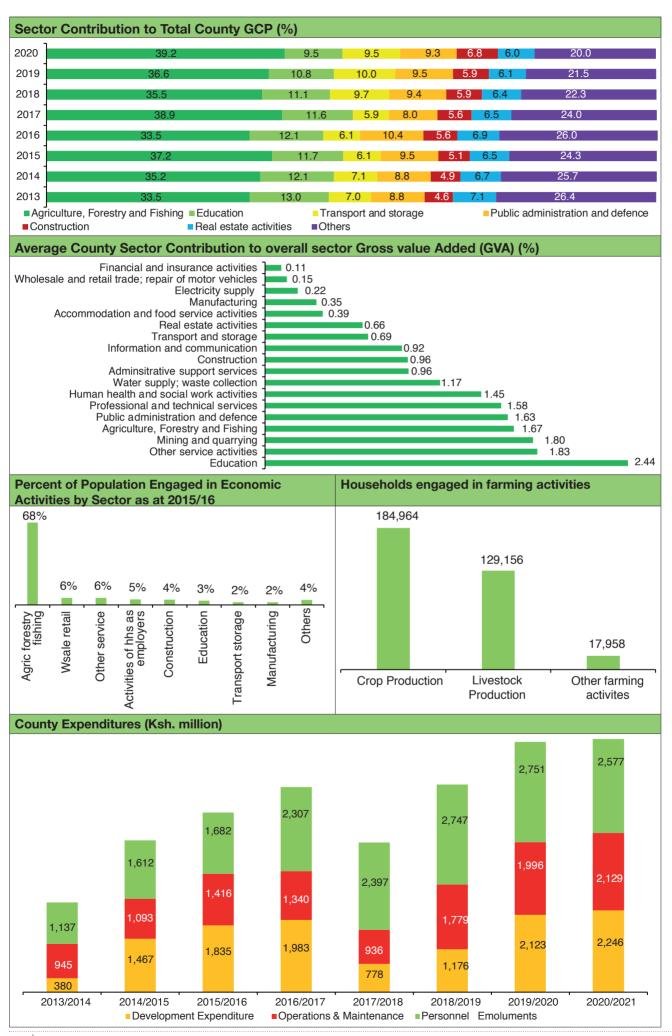
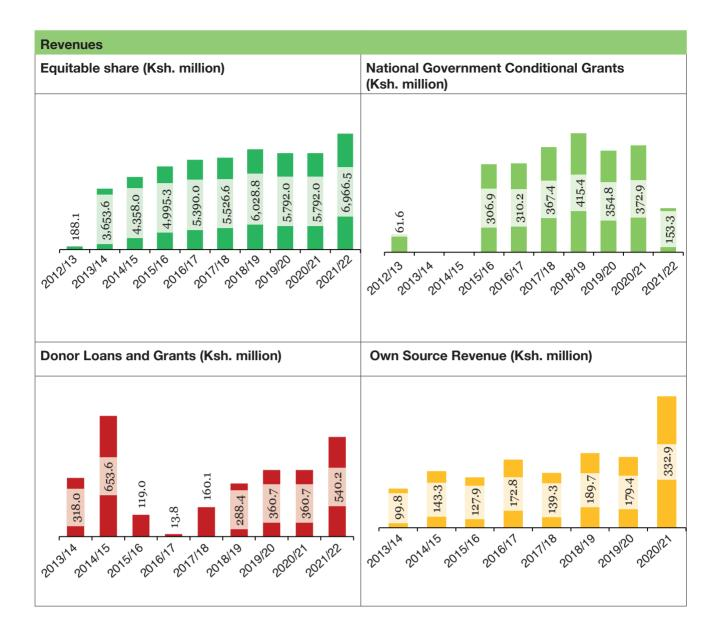
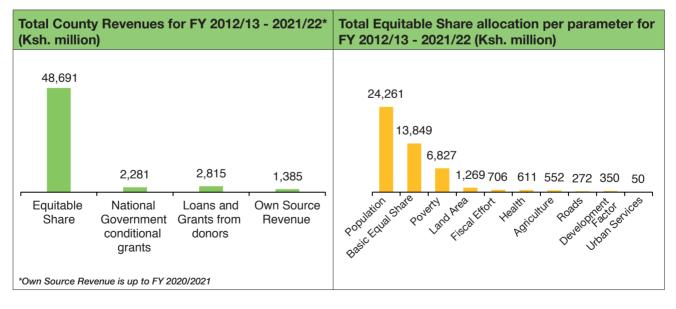
SIAYA COUNTY

County Headquarter	Siaya					
Regional bloc	Lake Region Economic Bloc					
Demographic data	2009	Rank	2019	Rank		
Population	842,304	21	993,183	19		
Rural	751,464	14	907,766	14		
Urban	90,840	31	85,417	32		
Population distribution (2019 Census)	Cohorts	Female	Male	Total		
			85,805	174,705		
			148,624	306,394		
	,		181,272	395,369		
	36-60 98,433		91,114	189,547		
	61+	80,715	70,741	151,456		
	2009	Rank	2019	Rank		
Households	199,615	17	250,698	17		
Rural	177,171	7	225,031	10		
Urban	22,444	31	25,667	33		
Households size	4.2	33	4.0	30		
Surface area (Sq. km)	2,530		2,530			
Population Density (people per sq. km)	333	15	393	15		
Sub counties	6					
Constituencies	6					
Wards		30				
Dominant economic activity	Agriculture, forestry	and fishing	Mango, Avoca	Mango, Avocado, Citrus		
Poverty Levels	2005/06	Rank	2015/16	Rank		
Poverty headcount	35.3	38	33.8	30		
Poverty gap	11.8	35	8.7	29		
Poverty severity			3.5	24		
Food poverty	2015/1	2015/16 Rank		nk		
Poverty headcount	27.3		35			
Poverty gap	7.2		31			
Poverty Severity	3.1		27			
Child Poverty	2015/16		Rank			
0-5 Years	33.4		30			
6-13 Years	39.5		30			
14-17 Years	38.0		34			
0-17 Years	37.2		30			
Gini Coefficient	32.8		36			
Age Dependency Ratio	97.9		14			
Old Age Dependency Ratio	11.5	11.5		6		
Child Dependency Ratio	86.5		8			









Socio-economic outcomes					
Health					
Health outcomes	2012/13	Rank	2019	Rank	
Child immunization (%)	81.6	4	92.1	30	
People Living with HIV	100,400	4	126,411	4	
Deliveries at health facility (%)	47.4	13	94.5	11	
	201		Rank		
Total Fertility Rate	3.5			21	
Infant Mortality Rate (Per 1,000 Live Births)	41.8		7		
Under five Mortality Rate (Per 1,000 Live Births)	67.4		5		
Maternal Mortality Rate (100,000 Live Births)	424		16		
	Male	Rank	Female	Rank	
Life Expectancy at Birth (Years), 2019	53.4	45	61.6	37	
Life Expectancy at 60 (Years), 2019	13.9	39	16.3	38	
	2015/16		Rank		
Morbidity (sick/injured) (%)	33.	2	4		
Health facilities (2020)	Public		Private		
No. of health facilities Level 5 / 6	0		0		
No. of health facilities Level 4	10)	14		
N. of health facilities Level 3	34		26		
No. of health facilities Level 2	118	118		69	
Health infrastructure and Personnel	2019		Rank		
Bed density per 10,000 population	14		22		
Health-workers per 10,000 population	14		20		
Health Expenditure	2019		Rank		
Average out of pocket outpatient expenditure (Ksh.)	1,617		27		
Average out of pocket inpatient expenditure (Ksh.)	337		35		
Health Insurance	2015/16		Rank		
Insurance coverage (%)	7.6		37		
Education	2009	Rank	2019	Rank	
Education Outcomes					
Population with primary education (%)	63.8	3	58.8	2	
Population with secondary education (%)	15.7	31	19.1	35	
Population with complete Primary or Higher education (%)			75.0	21	
Pre-Primary School Net Enrolment Rate (%)			79.8	16	
Primary School Net Enrolment Rate (%)			82.5	22	
Secondary School Net Enrolment Rate (%)			38.1	30	
	2009	Rank	2015/16	Rank	
Literacy levels (%)	66.2	29	89	26	
School Outcomes	2009	Rank	2015/16	Rank	
Primary school net attendance rates (%)	84.8	21	83	28	
Secondary school net attendance rates (%)	18.6	27	31.5	28	
School Infrastructure, 2019					
No of schools	Public		Private		
ECDE centres	679		473		
Primary schools	653		198		
Secondary schools	243		3		
No. of teachers	Public		Private		
ECDE centres	1,431		1,069		
Primary schools	6,087		933		
Secondary schools	2,412		23		
Pupils Teachers Ratio (PTR)	Public		Private		
ECDE centres	46		32		
Primary schools	42		17		
Secondary schools	38		7		

	2019		Rank	
Public Primary schools connected to electricity (%)	98.2		14	
Water & Sanitation	2009	Rank	2019	Rank
Households accessing safe drinking water (%)	36.1	39	55.1	27
Households accessing improved sanitation (%)	47.9	34	81.5	26
Energy	2009	Rank	2019	Rank
Households accessing electricity (%)	4.3	40	19.6	40
Roads	2019		Rank	
Rural Access Index (RAI)-%	78		20	
ICT	2019		Rank	
Population accessing internet (%)	8.7		31	
Population owning mobile phones (%)	44.1		21	

Selected Social Services Access Rates and Poverty Levels by Constituency

